## St. Lucie River Estuary Water Quality Report

This information is provided by the Florida Oceanographic Society with support of the Marine Resources Council. It is collected by the Citizen Volunteer Water Quality Monitoring Network. For historical data go to our website at: http://www.floridaocean.org


For sample results related to bacteria levels go to:

http://martin.floridahealth.gov/programs-and-services/ and click on the Environmental Health link


Posted: 05/24/18

Overall Grade: 67% D+ POOR

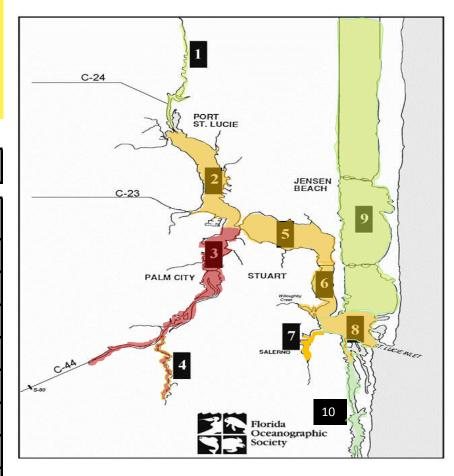
Zone/	Water	рΗ	Visibility	Salinity	Dissolved	Location
Location	Temp. Deg. F		(Secchi) Meters	ppt	Oxygen mg/L	Score Grade
1. Winding North Fork	76	7.2	<b>0.6</b> Fair	<b>1</b> Fair	<b>4.6</b> Fair	71% C Satisfactory
2. North Fork	78	7.1	<b>0.7</b> Fair	<b>0</b> Poor	<b>4.7</b> Fair	61% D Poor
3. South Fork	76	7.1	<b>0.3</b> Poor	<b>0</b> Poor	<b>5.4</b> Good	56% F Destructive
4. Winding South Fork	76	7.1	<b>0.3</b> Poor	<b>0</b> Poor	<b>4.0</b> Fair	51% F Destructive
5. Wide Middle River	76	7.5	<b>0.5</b> Fair	<b>0</b> Poor	<b>5.8</b> Good	66% D Poor
6. Narrow Middle River	77	8.3	<b>0.6</b> Fair	<b>5</b> Poor	<b>6.5</b> Good	66% D Poor
7. Manatee Pocket	77	7.1	<b>0.8</b> Fair	<b>2</b> Poor	<b>6.4</b> Good	66% D Poor
8. Inlet Area	82	7.7	<b>0.7</b> Fair	<b>5</b> Poor	<b>5.7</b> Good	66% D Poor
9. Indian River Lagoon	78	8.1	<b>0.8</b> Fair	<b>28</b> Fair	<b>5.9</b> Good	76% C Satisfactory
10. Intracoastal Waterway South	81	7.6	<b>1.3</b> Good	<b>26</b> Fair	<b>5.2</b> Good	87% B Good







Comment: The data above may indicate areas of concern in the St. Lucie Estuary. Citizens should call the Florida Department of Environmental Protection (DEP) at 871-7662 or the South Florida Water Management District (SFWMD) 223-2600 to ask about the quality of a specific area and report observations of pollution.



Overall Grading								
Α	В	С	D	F				
100-90	89-80	79-70	69-60	69-0				
IDEAL	GOOD	SATISFACTORY	POOR	DESTRUCTIVE				

Salinity (ppt) Grading							
Zones	description	GOOD	FAIR	POOR			
1&4	upper north & south forks	2-8	1-2 or 8 - 15	< 1 or > 15			
2 & 3	lower north & south forks	15 - 25	10 - 15 or > 25	< 10			
5	wide middle river	> 20	15 - 20	< 15			
6	narrow middle river	> 25	20 - 25	< 20			
7	Manatee Pocket	> 27.5	20 - 27.5	< 20			
8	inlet	> 30	25 - 30	< 25			
6	IRL & Intracoastal W'wy	> 30	25 - 30	< 25			