St. Lucie River Estuary Water Quality Report

This information is provided by the Florida Oceanographic Society with support of the Marine Resources Council. It is collected by the Citizen Volunteer Water Quality Monitoring Network. For historical data go to our website at: http://www.floridaocean.org


For sample results related to bacteria levels go to:

http://martin.floridahealth.gov/programs-and-services/ and click on the Environmental Health link


Posted: 01/04/18

Overall Grade: 76% C SATISFACTORY

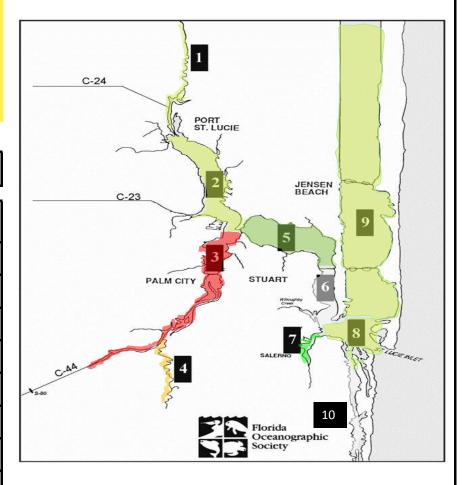
Zone/ Location	Water Temp. Deg. F	рН	Visibility (Secchi) Meters	Salinity ppt	Dissolved Oxygen mg/L	Location Score Grade
1. Winding North Fork	66	7.8	0.7 Fair	1 Fair	7.4 Good	76% C Satisfactory
2. North Fork	70	8.2	0.7 Fair	12 Fair	8.1 Good	76% C Satisfactory
3. South Fork	64	8.1	0.4 Poor	6 Poor	6.3 Good	56% F Destructive
4. Winding South Fork	68	7.7	0.6 Fair	1 Poor	5.0 Fair	61% D Poor
5. Wide Middle River	68	8.5	1.2 Good	15 Fair	8.5 Good	87% B Good
6. Narrow Middle River			Data	Not	Available	
7. Manatee Pocket	64	8.5	1.3 Good	30 Good	5.3 Good	97% A Ideal
8. Inlet Area	66	8.2	1.0 Good	24 Poor	7.0 Good	77% C Satisfactory
9. Indian River Lagoon	64	8.3	0.9 Fair	28 Fair	7.5 Good	76% C Satisfactory
10. Intracoastal Waterway South			Data	Not	Available	







Comment: The data above may indicate areas of concern in the St. Lucie Estuary. Citizens should call the Florida Department of Environmental Protection (DEP) at 871-7662 or the South Florida Water Management District (SFWMD) 223-2600 to ask about the quality of a specific area and report observations of pollution.



Overall Grading								
Α	В	С	D	F				
100-90	89-80	79-70	69-60	69-0				
IDEAL	GOOD	SATISFACTORY	POOR	DESTRUCTIVE				

Salinity (ppt) Grading							
Zones	description	GOOD	FAIR	POOR			
1&4	upper north & south forks	2-8	1-2 or 8 - 15	< 1 or > 15			
2 & 3	lower north & south forks	15 - 25	10 - 15 or > 25	< 10			
5	wide middle river	> 20	15 - 20	< 15			
6	narrow middle river	> 25	20 - 25	< 20			
7	Manatee Pocket	> 27.5	20 - 27.5	< 20			
8	inlet	> 30	25 - 30	< 25			
6	IRL & Intracoastal W'wy	> 30	25 - 30	< 25			