St. Lucie River Estuary Water Quality Report

This information is provided by the Florida Oceanographic Society with support of the Marine Resources Council. It is collected by the Citizen Volunteer Water Quality Monitoring Network. For historical data go to our website at: http://www.floridaocean.org


For sample results related to bacteria levels go to:

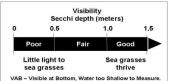
http://martin.floridahealth.gov/programs-and-services/ and click on the Environmental Health link

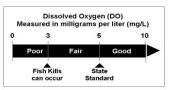
Posted: 10/17/19

Overall Grade: 84% B GOOD

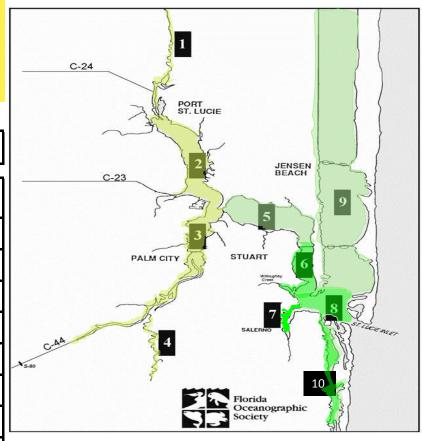
Zone/ Location	Water Temp. Deg. F	рН	Visibility (Secchi) Meters	Salinity ppt	Dissolved Oxygen mg/L	Location Score Grade
1. Winding North Fork	77	7.5	0.8 Fair	2 Fair	3.8 Fair	71% C Satisfactory
2. North Fork	81	7.8	1.4 Good	7 Poor	3.7 Fair	71% C Satisfactory
3. South Fork	79	7.6	0.7 Fair	11 Fair	3.7 Fair	71% C Satisfactory
4. Winding South Fork	81	7.6	0.9 Fair	2 Good	2.5 Poor	76% C Satisfactory
5. Wide Middle River	81	8.1	1.1 Good	17 Fair	4.6 Fair	81% B Good
6. Narrow Middle River	80	8.0	1.4 Good	25 Good	5.5 Good	97% A Ideal
7. Manatee Pocket	78	8.0	1.2 Good	28 Good	7.0 Good	97% A Ideal
8. Inlet Area	83	8.2	1.2 Good	32 Good	5.5 Good	97% A Ideal
9. Indian River Lagoon	79	8.0	0.8 Fair	34 Good	5.3 Good	87% B Good
10. Intracoastal Waterway South	80	7.8	1.8 Good	32 Good	4.5 Fair	92% A Ideal







Comment: The data above may indicate areas of concern in the St. Lucie Estuary. Citizens should call the Florida Department of Environmental Protection (DEP) at 871-7662 or the South Florida Water Management District (SFWMD) 223-2600 to ask about the quality of a specific area and report observations of pollution.



Overall Grading							
Α	В	O	D	F			
100-90	89-80	79-70	69-60	69-0			
IDEAL	GOOD	SATISFACTORY	POOR	DESTRUCTIVE			

Salinity (ppt) Grading							
Zones	description	GOOD	GOOD FAIR				
1&4	upper north & south forks	2-8	1-2 or 8 - 15	<1 or > 15			
2 & 3	lower north & south forks	15 - 25	10 - 15 or > 25	< 10			
5	wide middle river	> 20	15 - 20	< 15			
6	narrow middle river	> 25	20 - 25	< 20			
7	Manatee Pocket	> 27.5	20 - 27.5	< 20			
8	inlet	> 30	25 - 30	< 25			
6	IRL & Intracoastal W'wy	> 30	25 - 30	< 25			