St. Lucie River Estuary Water Quality Report

This information is provided by the Florida Oceanographic Society with support of the Marine Resources Council. It is collected by the Citizen Volunteer Water Quality Monitoring Network. For historical data go to our website at: http://www.floridaocean.org


For sample results related to bacteria levels go to:

http://martin.floridahealth.gov/programs-and-services/ and click on the Environmental Health link


Posted: 06/20/19

Overall Grade: 75% C SATISFACTORY

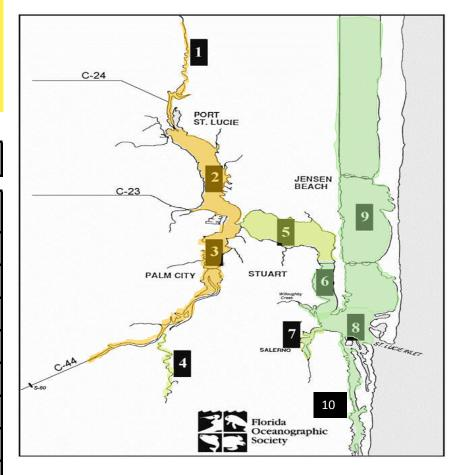
Zone/	Water	рН	Visibility	Salinity	Dissolved	Location
Location	Temp. Deg. F		(Secchi) Meters	ppt	Oxygen mg/L	Score Grade
Winding North Fork	82	7.5	0.7 Fair	1 Poor	5.3 Good	66% D Poor
2. North Fork	84	7.8	0.6 Fair	7 Poor	5.1 Good	66% D Poor
3. South Fork	81	7.8	0.5 Poor	14 Fair	4.1 Fair	61% D Poor
4. Winding South Fork	82	7.7	0.7 Fair	1 Fair	3.4 Fair	71% C Satisfactory
5. Wide Middle River	84	8.0	0.6 Fair	19 Fair	4.0 Fair	71% C Satisfactory
6. Narrow Middle River	82	8.0	1.1 Good	24 Fair	5.5 Good	87% B Good
7. Manatee Pocket	83	7.8	1.2 Good	11 Poor	5.9 Good	77% C Satisfactory
8. Inlet Area	82	8.3	0.8 Fair	31 Good	4.9 Fair	81% B Good
9. Indian River Lagoon	81	8.0	0.7 Fair	34 Good	5.4 Good	87% B Good
10. Intracoastal Waterway South	83	7.8	1.0 Good	28 Fair	4.6 Fair	81% B Good







Comment: The data above may indicate areas of concern in the St. Lucie Estuary. Citizens should call the Florida Department of Environmental Protection (DEP) at 871-7662 or the South Florida Water Management District (SFWMD) 223-2600 to ask about the quality of a specific area and report observations of pollution.



Overall Grading								
Α	В	С	D	F				
100-90	89-80	79-70	69-60	69-0				
IDEAL	GOOD	SATISFACTORY	POOR	DESTRUCTIVE				

Salinity (ppt) Grading							
Zones	description	GOOD	FAIR	POOR			
1&4	upper north & south forks	2-8	1-2 or 8 - 15	< 1 or > 15			
2 & 3	lower north & south forks	15 - 25	10 - 15 or > 25	< 10			
5	wide middle river	> 20	15 - 20	< 15			
6	narrow middle river	> 25	20 - 25	< 20			
7	Manatee Pocket	> 27.5	20 - 27.5	< 20			
8	inlet	> 30	25 - 30	< 25			
6	IRL & Intracoastal W'wy	> 30	25 - 30	< 25			