St. Lucie River Estuary Water Quality Report

This information is provided by the Florida Oceanographic Society with support of the Marine Resources Council. It is collected by the Citizen Volunteer Water Quality Monitoring Network. For historical data go to our website at: http://www.floridaocean.org


For sample results related to bacteria levels go to:

http://martin.floridahealth.gov/programs-and-services/ and click on the Environmental Health link


Posted: 03/21/19

Overall Grade: 84% B GOOD

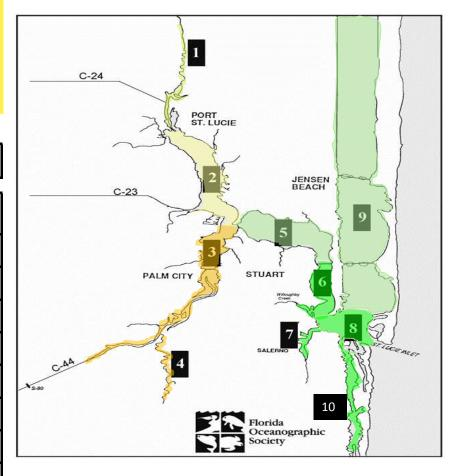
Zone/ Location	Water Temp. Deg. F	рН	Visibility (Secchi) Meters	Salinity ppt	Dissolved Oxygen mg/L	Location Score Grade
1. Winding North Fork	69	7.5	0.8 Fair	2 Fair	5.1 Good	76% C Satisfactory
2. North Fork	73	8.0	0.9 Fair	12 Fair	5.9 Good	76% C Satisfactory
3. South Fork	72	8.0	0.6 Fair	9 Poor	5.2 Good	66% D Poor
4. Winding South Fork	73	8.1	0.7 Fair	0 Poor	5.2 Good	66% D Poor
5. Wide Middle River	73	8.1	0.9 Fair	20 Good	6.9 Good	87% B Good
6. Narrow Middle River	77	8.3	1.0 Good	25 Good	8.9 Good	97% A Ideal
7. Manatee Pocket	72	8.1	1.3 Good	30 Good	6.6 Good	97% A Ideal
8. Inlet Area	72	8.2	1.4 Good	31 Good	6.1 Good	97% A Ideal
9. Indian River Lagoon	71	8.0	0.8 Fair	34 Good	6.3 Good	87% B Good
10. Intracoastal Waterway South	76	7.7	1.2 Good	30 Good	4.0 Fair	92% A Ideal







Comment: The data above may indicate areas of concern in the St. Lucie Estuary. Citizens should call the Florida Department of Environmental Protection (DEP) at 871-7662 or the South Florida Water Management District (SFWMD) 223-2600 to ask about the quality of a specific area and report observations of pollution.



Overall Grading							
Α	В	С	D	F			
100-90	89-80	79-70	69-60	69-0			
IDEAL	GOOD	SATISFACTORY	POOR	DESTRUCTIVE			

Salinity (ppt) Grading							
Zones	description	GOOD	FAIR	POOR			
1&4	upper north & south forks	2-8	1-2 or 8 - 15	<1 or > 15			
2 & 3	lower north & south forks	15 - 25	10 - 15 or > 25	< 10			
5	wide middle river	> 20	15 - 20	< 15			
6	narrow middle river	> 25	20 - 25	< 20			
7	Manatee Pocket	> 27.5	20 - 27.5	< 20			
8	inlet	> 30	25 - 30	< 25			
6	IRL & Intracoastal W'wy	> 30	25 - 30	< 25			