St. Lucie River Estuary Water Quality Report

This information is provided by the Florida Oceanographic Society with support of the Marine Resources Council. It is collected by the Citizen Volunteer Water Quality Monitoring Network. For historical data go to our website at: http://www.floridaocean.org


For sample results related to bacteria levels go to:

http://martin.floridahealth.gov/programs-and-services/ and click on the Environmental Health link


Posted: 03/14/19

Overall Grade: 81% B- GOOD

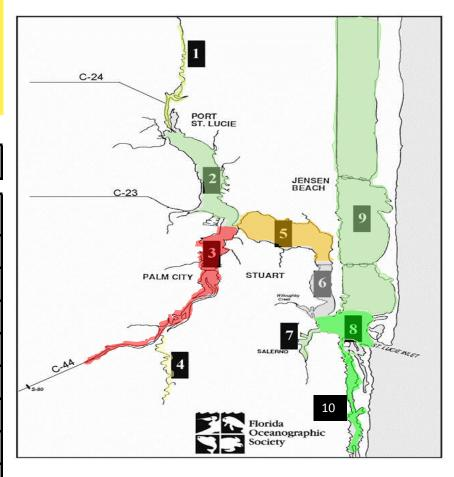
Zone/ Location	Water Temp. Deg. F	рН	Visibility (Secchi) Meters	Salinity ppt	Dissolved Oxygen mg/L	Location Score Grade
1. Winding North Fork	74	7.6	0.8 Fair	2 Fair	5.8 Good	76% C Satisfactory
2. North Fork	79	8.2	1.1 Good	10 Fair	6.8 Good	87% B Good
3. South Fork	76	7.9	0.5 Poor	3 Poor	5.6 Good	56% F Destructive
4. Winding South Fork	74	8.1	0.7 Fair	1 Fair	5.3 Good	76% C Satisfactory
5. Wide Middle River	73	8.0	0.8 Fair	11 Poor	5.7 Good	66% D Poor
6. Narrow Middle River			Data	Not	Available	
7. Manatee Pocket	73	8.0	1.2 Good	25 Fair	5.5 Good	87% B Good
8. Inlet Area	78	8.2	1.5 Good	30 Good	5.3 Good	97% A Ideal
9. Indian River Lagoon	70	8.1	0.9 Fair	34 Good	5.7 Good	87% B Good
10. Intracoastal Waterway South	78	7.9	1.4 Good	33 Good	5.1 Good	97% A Ideal







Comment: The data above may indicate areas of concern in the St. Lucie Estuary. Citizens should call the Florida Department of Environmental Protection (DEP) at 871-7662 or the South Florida Water Management District (SFWMD) 223-2600 to ask about the quality of a specific area and report observations of pollution.



Overall Grading							
Α	В	С	D	F			
100-90	89-80	79-70	69-60	69-0			
IDEAL	GOOD	SATISFACTORY	POOR	DESTRUCTIVE			

	Salinity (ppt) Grading								
Zones	description	GOOD	FAIR	POOR					
1&4	upper north & south forks	2-8	1-2 or 8 - 15	<1 or>15					
2 & 3	lower north & south forks	15 - 25	10 - 15 or > 25	< 10					
5	wide middle river	> 20	15 - 20	< 15					
6	narrow middle river	> 25	20 - 25	< 20					
7	Manatee Pocket	> 27.5	20 - 27.5	< 20					
8	inlet	> 30	25 - 30	< 25					
6	IRL & Intracoastal W'wy	> 30	25 - 30	< 25					