## St. Lucie River Estuary Water Quality Report This information is provided by the Florida Oceanographic Society with support of the Marine

This information is provided by the Florida Oceanographic Society with support of the Marine Resources Council. It is collected by the Citizen Volunteer Water Quality Monitoring Network. For historical data go to our website at: http://www.floridaocean.org


For sample results related to bacteria levels go to:

http://martin.floridahealth.gov/programs-and-services/ and click on the Environmental Health link


Posted: 02/28/19

Overall Grade:	86%	В	GOOD
----------------	-----	---	------

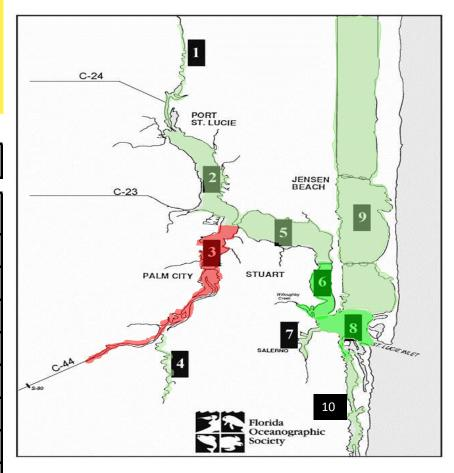
Zone/ Location	Water Temp. Deg. F	рН	Visibility (Secchi) Meters	Salinity ppt	Dissolved Oxygen mg/L	Location Score Grade
1. Winding North Fork	75	7.5	<b>0.8</b> Fair	<b>3</b> Good	<b>5.5</b> Good	87% B Good
2. North Fork	75	8.0	<b>0.9</b> Fair	<b>15</b> Good	<b>6.1</b> Good	87% B Good
3. South Fork	76	8.0	<b>0.5</b> Poor	<b>6</b> Poor	<b>5.7</b> Good	56% F Destructive
4. Winding South Fork	77	8.1	<b>0.7</b> Fair	<b>3</b> Good	<b>5.1</b> Good	87% B Good
5. Wide Middle River	75	8.2	<b>0.8</b> Fair	<b>20</b> Good	<b>6.4</b> Good	87% B Good
6. Narrow Middle River	75	8.3	<b>1.9</b> Good	<b>30</b> Good	<b>6.2</b> Good	97% A Ideal
7. Manatee Pocket	73	7.4	<b>1.2</b> Good	<b>23</b> Fair	<b>5.8</b> Good	87% B Good
8. Inlet Area	76	8.1	<b>1.3</b> Good	<b>32</b> Good	<b>5.6</b> Good	97% A Ideal
9. Indian River Lagoon	73	8.2	<b>0.8</b> Fair	<b>36</b> Good	<b>5.8</b> Good	87% B Good
10. Intracoastal Waterway South	79	7.7	<b>0.8</b> Fair	<b>34</b> Good	<b>5.1</b> Good	87% B Good







Comment: The data above may indicate areas of concern in the St. Lucie Estuary. Citizens should call the Florida Department of Environmental Protection (DEP) at 871-7662 or the South Florida Water Management District (SFWMD) 223-2600 to ask about the quality of a specific area and report observations of pollution.



Overall Grading						
Α	В	С	D	F		
100-90	89-80	79-70	69-60	69-0		
IDEAL	GOOD	SATISFACTORY	POOR	DESTRUCTIVE		

Salinity (ppt) Grading					
Zones	description	GOOD	FAIR	POOR	
1&4	upper north & south forks	2-8	1-2 or 8 - 15	<1 or > 15	
2 & 3	lower north & south forks	15 - 25	10 - 15 or > 25	< 10	
5	wide middle river	> 20	15 - 20	< 15	
6	narrow middle river	> 25	20 - 25	< 20	
7	Manatee Pocket	> 27.5	20 - 27.5	< 20	
8	inlet	> 30	25 - 30	< 25	
6	IRL & Intracoastal W'wy	> 30	25 - 30	< 25	